Arnhem Highway Duplication from Stuart Highway to Kostka Road





Department of INFRASTRUCTURE, PLANNING AND LOGISTICS

About the updated duplication concept design

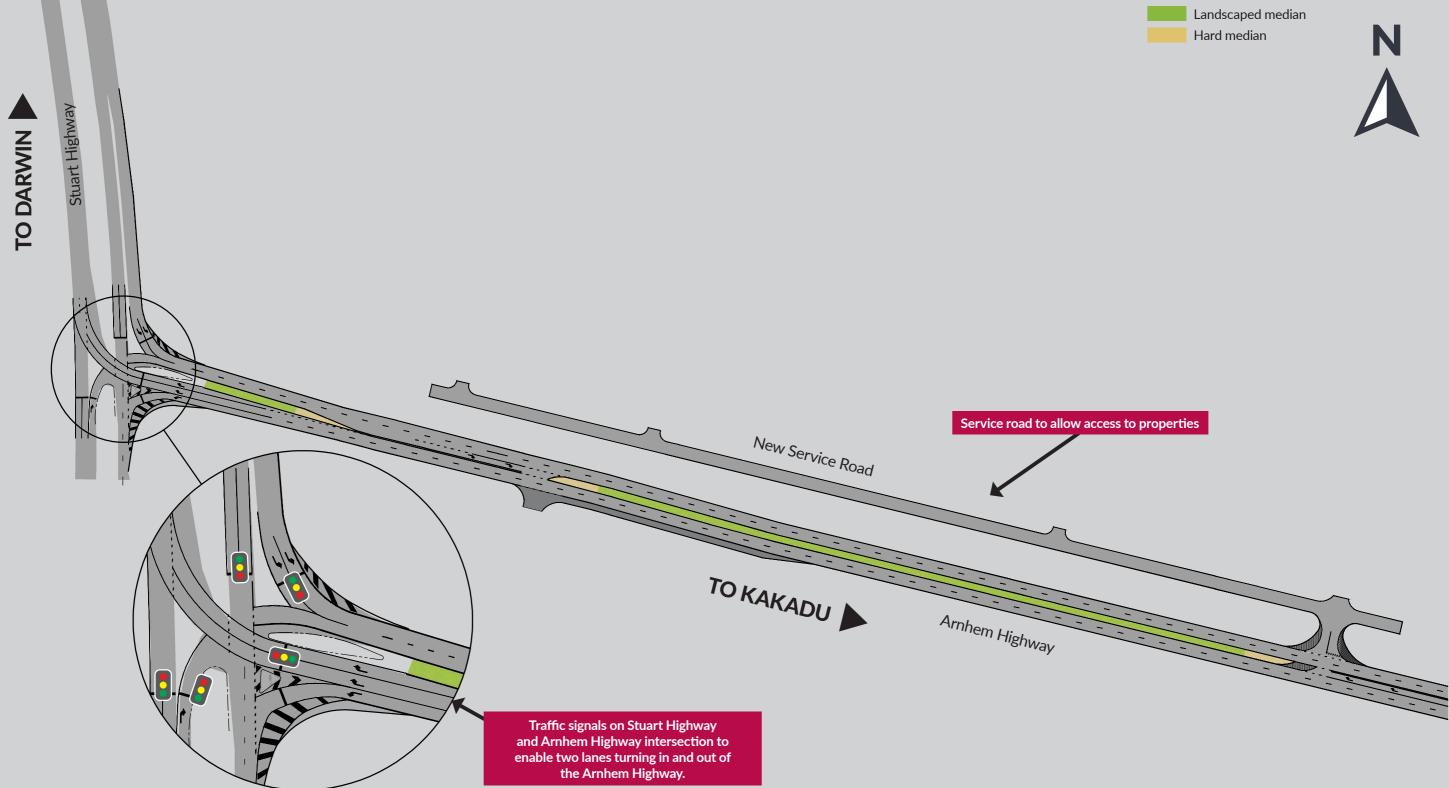
- The Arnhem Highway duplication concept design includes:
 - dual lanes each way between the Stuart Highway and Koskta Road a hard median to safely separate traffic
 - regular U-turn spaces to allow access to all businesses and properties on their side of the highway
- new intersection arrangements to improve safety and efficiency.

Updates based on community feedback

- The concept design now includes the following key improvements based on feedback in late 2021:
 - fully signalised traffic lights at Stuart Highway-Arnhem Highway intersection
 - four way signalised intersection at Hayball Road and Power Road to allow properties to retain safe and direct access in all directions and facilitate a future north-south collector route through Humpty Doo no change to the alignment of Spencley Road and no signalisation of Spencley Road and Kennedy Road intesections
 - extending and connecting Challoner Circuit to the Arnhem Highway to allow safe and efficient traffic through local shops and schools a P-turn between Zamia Road and Trippe Road to allow large vehicles to U-turn safely
 - a staggered four-way intersection at Trippe Road to allow for heavy vehicle movements to and from the quarry to the south
 - extending the existing shared path through the entire duplication area on the southern side of the highway

Vanderrie Road

Arnhem Highway Duplication Arnhem Highway/Stuart Highway Intersection





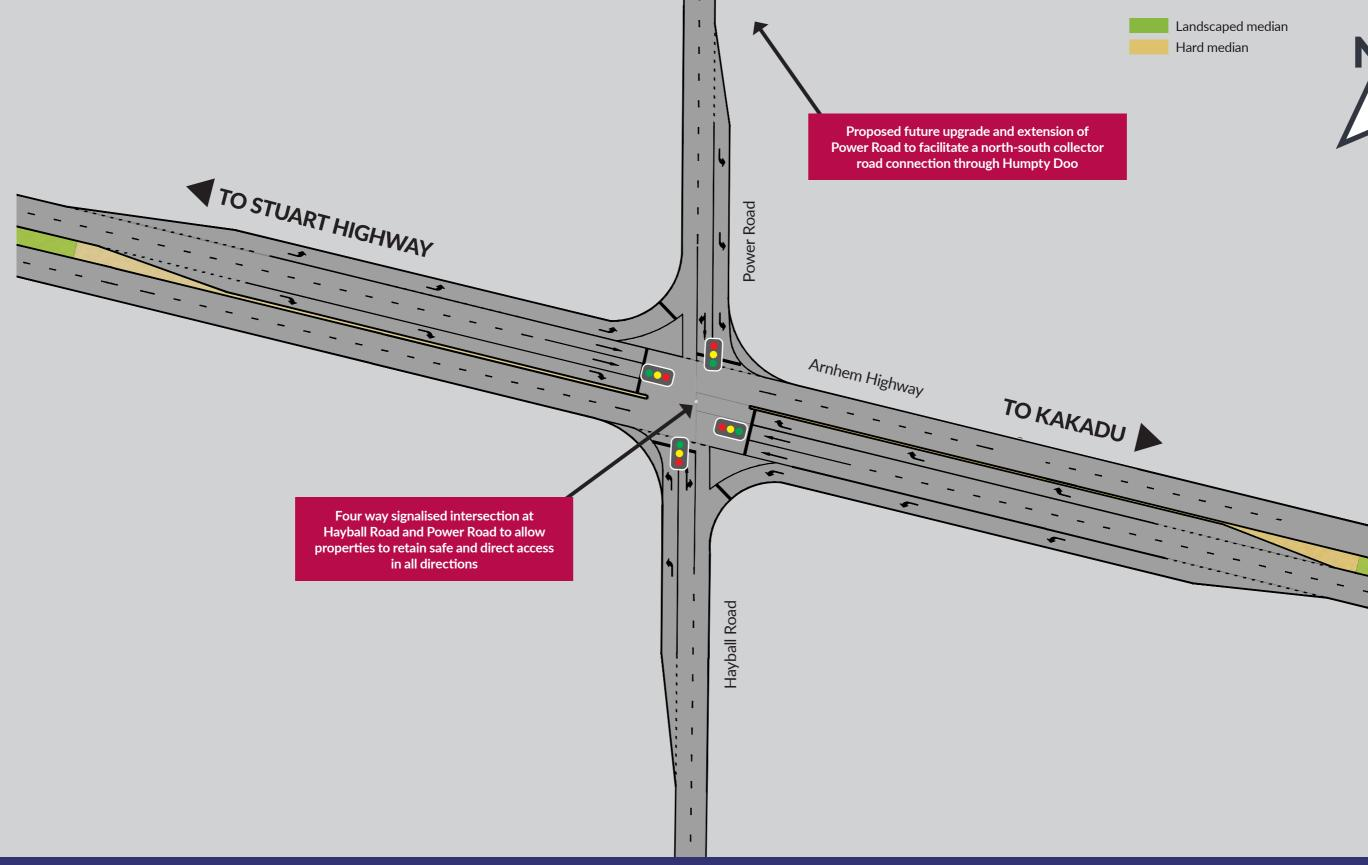
Department of INFRASTRUCTURE, PLANNING AND LÓGISTICS







Arnhem Highway Duplication Signalised Intersection Arnhem Highway/Power Road/Hayball Road





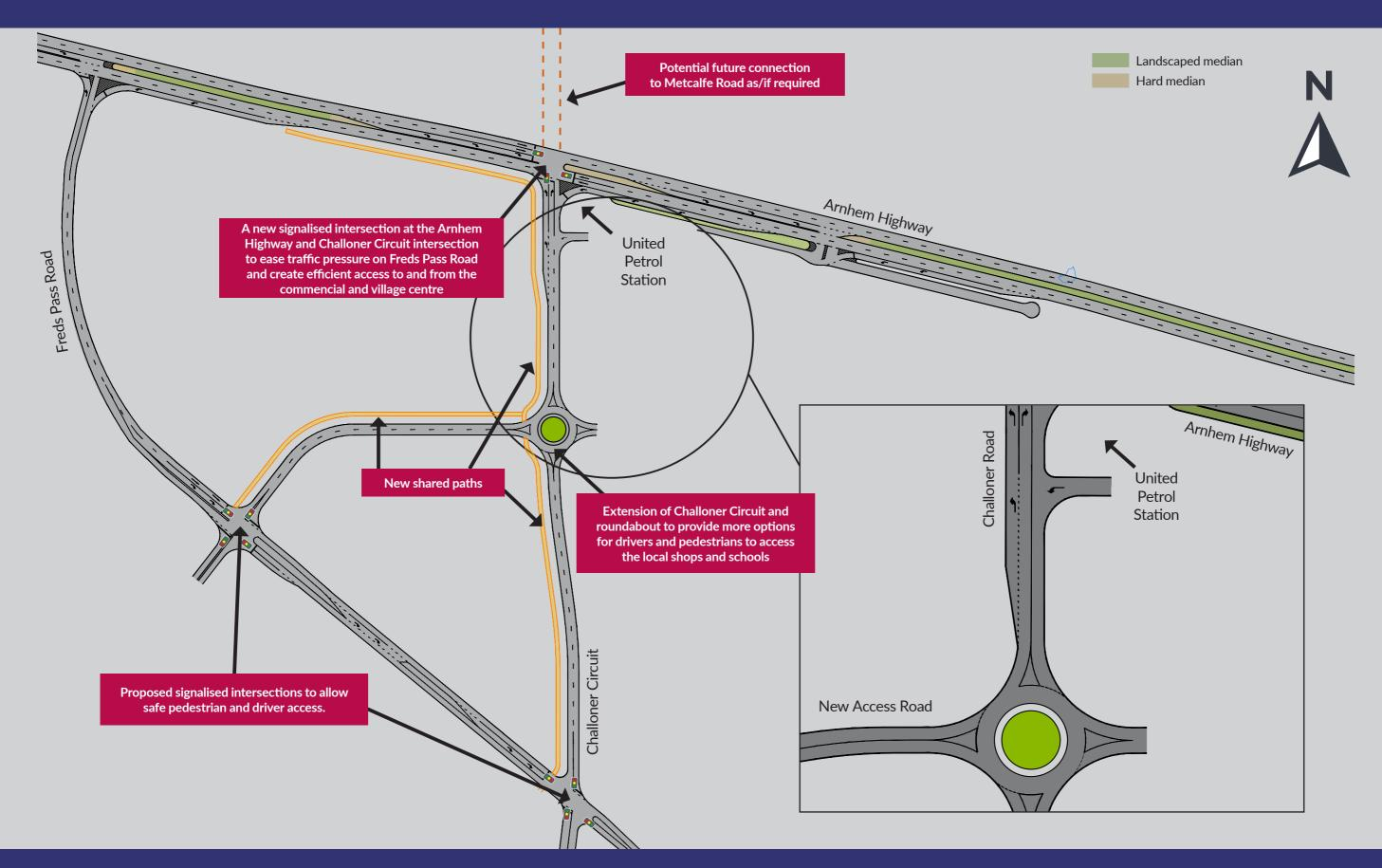
Department of INFRASTRUCTURE, PLANNING AND LOGISTICS







Arnhem Highway Duplication Freds Pass Road and Challoner Circuit

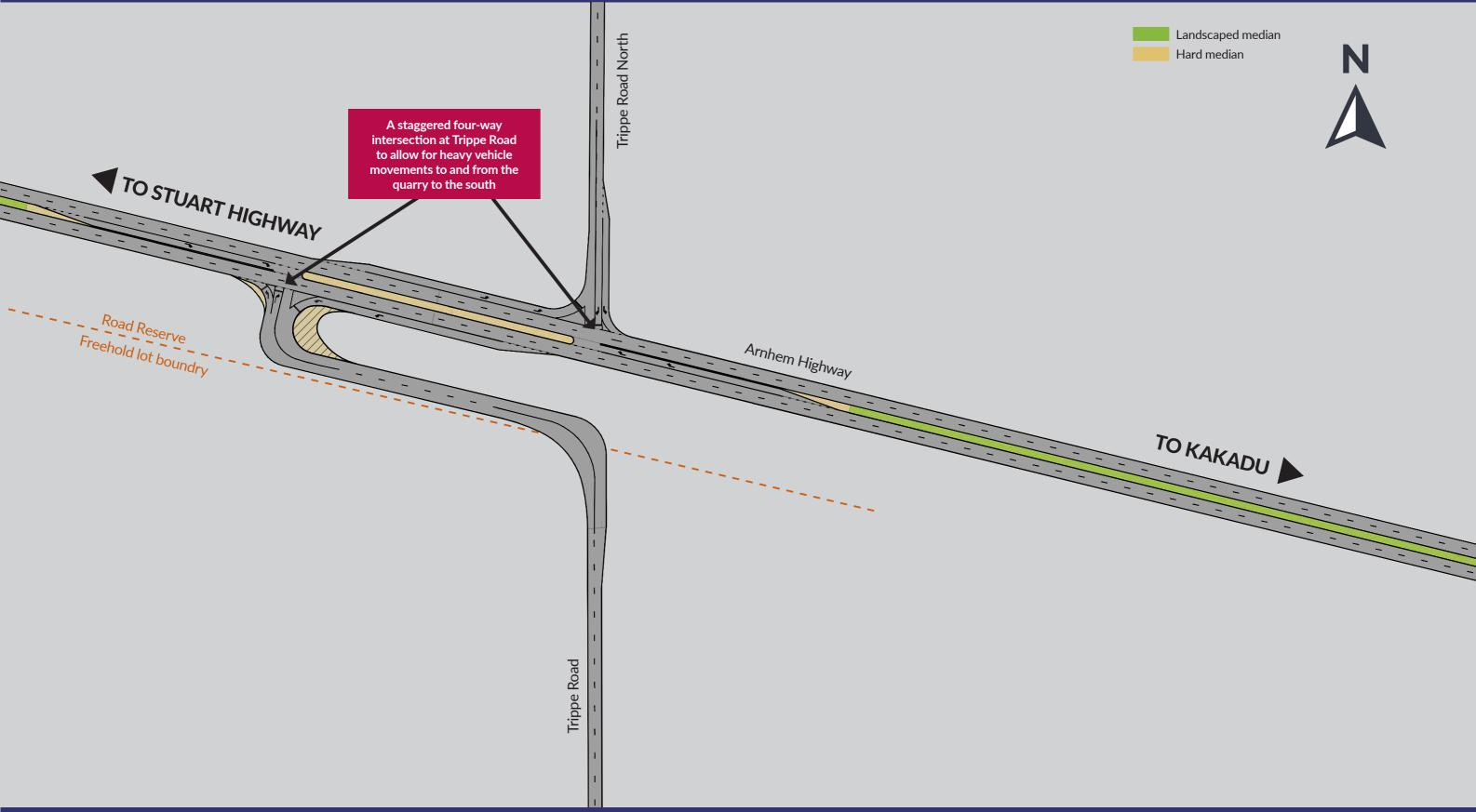




Department of INFRASTRUCTURE, PLANNING AND LOGISTICS



Arnhem Highway Duplication Trippe Road realignment





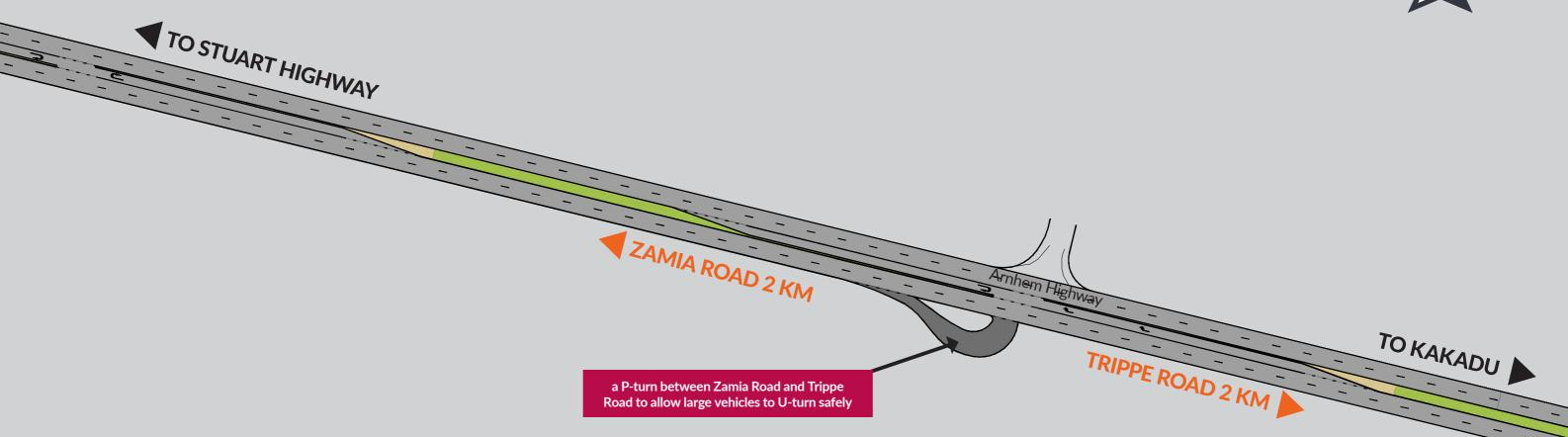
Department of INFRASTRUCTURE, PLANNING AND LÓGISTICS







Arnhem Highway Duplication P-turn





Department of INFRASTRUCTURE, PLANNING AND LOGISTICS

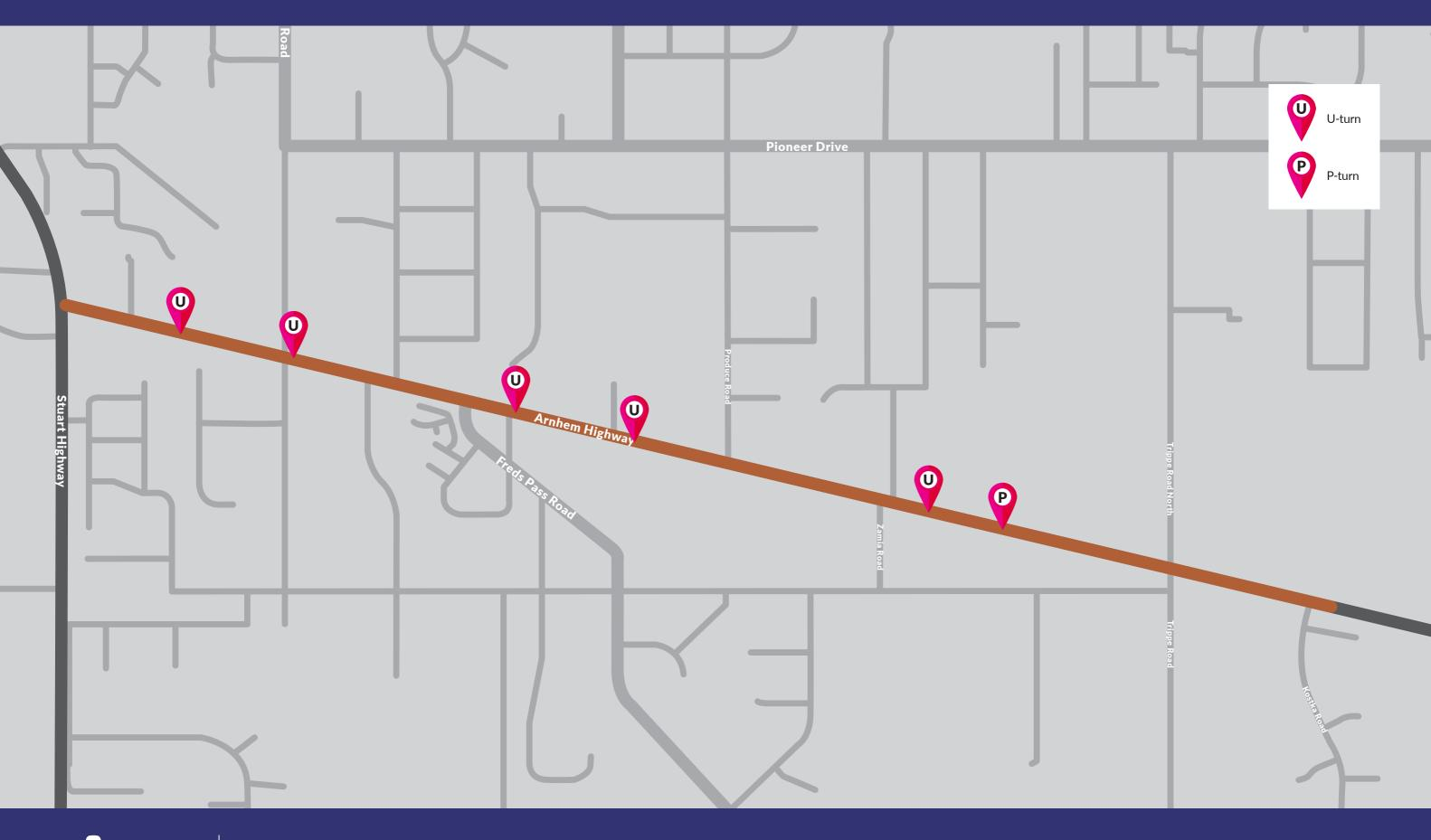




Landscaped median Hard median



Arnhem Highway Duplication U-turn and P-turn locations along Arnhem Highway





Department of INFRASTRUCTURE, PLANNING AND LOGISTICS